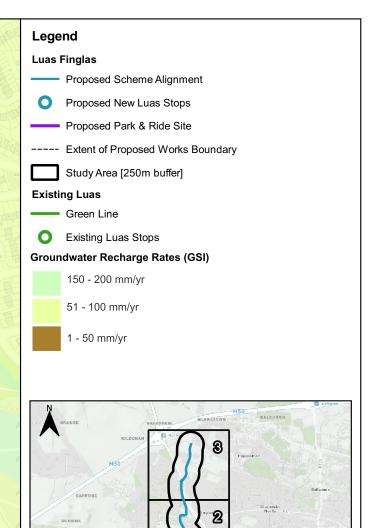


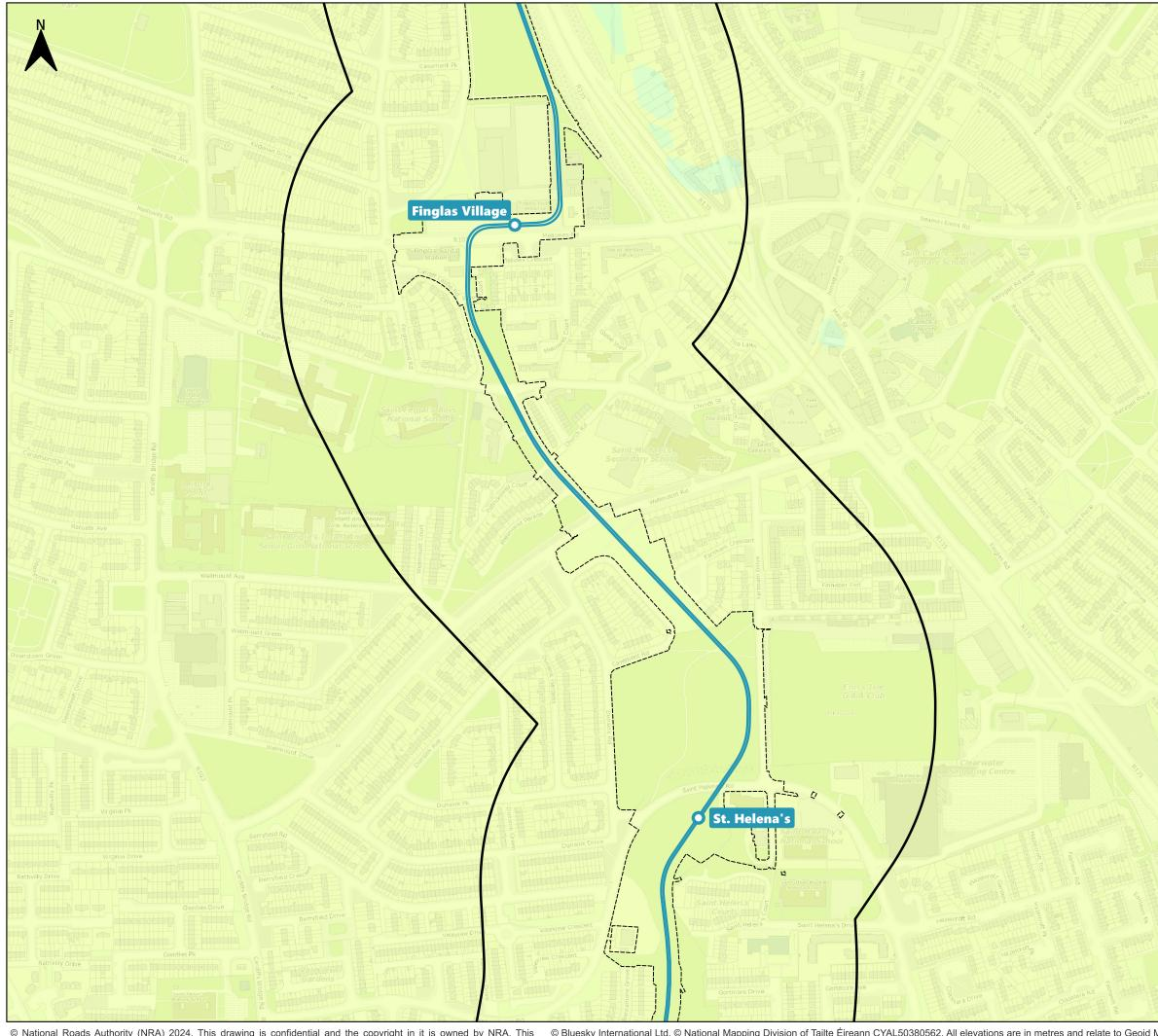
© National Roads Authority (NRA) 2024. This drawing is confidential and the copyright in it is owned by NRA. This drawing must not be either loaned, copied or otherwise reproduced in whole or in part or used for any purpose without the prior permission of NRA. Transport Infrastructure Ireland (TII) is an operational name of the National Roads Authority.

© Bluesky International Ltd. © National Mapping Division of Tailte Éireann CYAL50380562. All elevations are in metres and relate to Geoid Model (OSGM02) Malin Head as defined by existing Project Control. All Co-ordinates are in Irish Transverse Mercator Grid (ITM) as defined by VRS active GNSS station Tallaght College (TLLG).



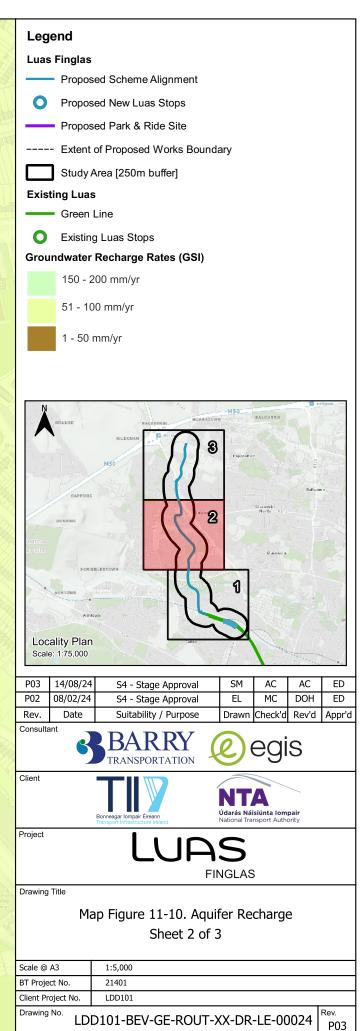
								_	
-	P03	14/08/24	S4 - Stage Approval		SM	AC	AC	ED	
_	P02	08/02/24	S4 - Stage Approval		EL	MC	DOH	ED	
	Rev.	Date	Suitability / Purpose		Drawn	Check'd	Rev'd	Appr'	
1-14-52	Consulta	Consultant BARRY Legis							
1 2 2 BUL	Client Bonneagar lompair Éireann Transport Infrastructure Ireland				Ń Údarás Nálslúnta Iompair National Transport Authority				
XXXXX X	Project	Project							
X	Drawing Title								
		Map Figure 11-10. Aquifer Recharge Sheet 1 of 3							
Letter 1	Sheet 1 OF 5								
	Scale @	A3	1:5,000						
A.M.	BT Project No.		21401						
11	Client Project No.		LDD101						
	Drawing No. LDD101-BEV-GE-ROUT-XX-DR-LE-00023 P03								
A A		This drawing is not to be used in whole or part other than the intended purpose and project as defined on this drawing. Refer to the contract for full terms and conditions.							

Locality Plan Scale: 1:75,000



© National Roads Authority (NRA) 2024. This drawing is confidential and the copyright in it is owned by NRA. This drawing must not be either loaned, copied or otherwise reproduced in whole or in part or used for any purpose without the prior permission of NRA. Transport Infrastructure Ireland (TII) is an operational name of the National Roads Authority.

© Bluesky International Ltd. © National Mapping Division of Tailte Éireann CYAL50380562. All elevations are in metres and relate to Geoid Model (OSGM02) Malin Head as defined by existing Project Control. All Co-ordinates are in Irish Transverse Mercator Grid (ITM) as defined by VRS active GNSS station Tallaght College (TLLG).



This drawing is not to be used in whole or part other than the intended purpose and project as defined on this drawing. Refer to the contract for full terms and conditions.



© National Roads Authority (NRA) 2024. This drawing is confidential and the copyright in it is owned by NRA. This drawing must not be either loaned, copied or otherwise reproduced in whole or in part or used for any purpose without the prior permission of NRA. Transport Infrastructure Ireland (TII) is an operational name of the National Roads Authority.

© Bluesky International Ltd. © National Mapping Division of Tailte Éireann CYAL50380562. All elevations are in metres and relate to Geoid Model (OSGM02) Malin Head as defined by existing Project Control. All Co-ordinates are in Irish Transverse Mercator Grid (ITM) as defined by VRS active GNSS station Tallaght College (TLLG).

